2019 Tourism Best Management Practices





Celebrating
More than 20 Years
of Making Tourism
Work for Juneau
1997-2019

<u> </u>			

Table of Contents

Agreements Regarding Transportation and Vehicles
Agreements Regarding Flightseeing (Helicopter & Fixed Wing)
Agreements Regarding Walking, Hiking, Bicycling & Zipline Tours
Agreements Regarding Cruise Ships
Agreements Regarding Docks, Harbors, the Airport & all CBJ Staging Areas
Agreements Regarding Marine Tour, Sightseeing, and Sportfishing Operators
Agreements Regarding Restaurants and Hospitality Businesses
Agreements Regarding Shoreside Tour Brokers
Agreements Regarding Downtown Retail Businesses
General Agreements for All TBMP Participants
Program Contacts
ATTACHMENT A: Commercial Passenger Vehicle Code
ATTACHMENT B: Marine Vessel Visible Emission Standards (18 AAC 50.070)
ATTACHMENT C: The Sounds of a Port
ATTACHMENT D: TBMP Employee Agreement (sample #1)
ATTACHMENT E: TBMP Employee Agreement (sample #2)14
ATTACHMENT F: TBMP Internal Observation Form
ATTACHMENT G: TBMP Air Operator Letter of Agreement
LETTER OF AGREEMENT
ATTACHMENT H: Marine Mammal Protection Act and Endangered Species Act Regulations 17
ATTACHMENT I: Wilderness Best Management Practices for Tracy Arm-Fords Terror Wilderness (Note: this WBMP document is for informational purposes)
ATTACHMENT J: Juneau Cruise Ship Schedule



<u> </u>			

2019 Tourism Best Management Practices

Begun in 1997, Tourism Best Management Practices (TBMP) are intended to minimize the impacts of tourism in a manner which addresses both resident and industry concerns and enhances our visitors' experience in the Capital City. This program is a cooperative effort of Juneau tour operators, cruise lines, transportation providers, merchants, hospitality businesses, tour brokers, the Tongass National Forest, and the City and Borough of Juneau (CBJ). These guidelines, however, do not replace applicable city, state, or federal regulations. By actively participating in this voluntary program, participants demonstrate their commitment to address key community concerns. It is equally important for residents to help operators and the CBJ monitor the success of this program by providing constructive feedback via the Tourism Best Management Practices Hotline. Contact the Tourism Hotline by sending an e-mail to: hotline@traveljuneau.com. Using this email address is the best method to ensure that your concern is viewed and responded to in a timely and efficient manner. You may also register your concerns by calling the hotline phone number, 907-586-6774 after May 1st. TBMP encourages the community to utilize the hotline to register comments (see item #92). Residents are also encouraged to provide positive feedback via the hotline to recognize participants who are making a difference by following the guidelines and operating their business in a courteous and neighborhood-friendly manner. Being informed of residents' observations and concerns allows participants to consider the way in which they conduct their business to minimize impacts on the community. Visit our website at: www.tbmp.info.

TBMP participants will continue utilizing the internal observation program. This process encourages participants to notify each other if they observe **TBMP** guidelines not being followed. This program is intended to provide additional feedback to **TBMP** participants to assist them in continuing to reduce impacts in the community. (See attachment "F")

Participating businesses will also require employees to sign a **TBMP** agreement in which they certify that they have read, understood, and intend to abide by the practices outlined below. (See attachments "D" and "E").

The CBJ Assembly applauds the signatories to this document for their continued efforts on behalf of the community and the visitors they serve and **TBMP** appreciates the continued support of the Assembly.

In consideration of all visitors, local residents, and fellow industry employees and businesses, the following guidelines are in place in an effort to maintain a friendly business atmosphere and an aesthetically welcoming environment in Juneau. Agreeing to sign on to the program also expresses your support of the program, which is in place to allow members to work cooperatively to minimize impacts and protect the very qualities that make Juneau a great place to live and to visit.

Agreements Regarding Transportation and Vehicles

Commercial passenger vehicles are required to comply with CBJ Administrative Code (Title 20: Business Regulations, Chapter 40: Commercial Passenger Vehicles—relevant sections are included as attachment "A"). For purposes of this program, vehicles include motorcoaches, buses, mini-buses, limos, vans, trolleys, taxis, motorcycles, and pedi-cabs. Residents should remember that tour vehicles are sometimes used for non-tour activities, including charters, government service contracts, school field trips and charity work. While this program focuses on tour activities, operators agree to conduct all activities in a courteous manner and to emphasize these guidelines during pre-season training.





- 1. PRE-SEASON TRANSPORTATION MEETING: All transportation companies who utilize the downtown and/or Statter Harbor/Auke Bay staging areas will agree to send a representative to a preseason transportation meeting to discuss the implementation of a plan to ease vehicle congestion and conflicts in these areas.
- 2. DOWNTOWN TRAFFIC/STAGING: All companies utilizing the Alaska Steamship Dock, Cruise Ship Terminal and Columbia Lot staging areas should be aware of times when congestion into and out of these lots will be at peak level. Dispatchers and drivers will assist in promoting efficient traffic flow in the area by managing vehicle movements in a courteous manner and by yielding to other vehicles and users as necessary.
- 3. **COLUMBIA LOT STAGING:** The last staging lane nearest the tram marked A/B zone in this lot will be considered a "priority staging lane" for Mendenhall Glacier Shuttles. Other vehicles that enter the Columbia (Tram) Lot to stage for pickup/drop-offs are encouraged to first utilize the two B zone lanes and the two A/B zone lanes closest to the road whenever possible. This "priority lane" will NOT be marked, striped or designated in any way other than being mentioned in this guideline.
- 4. STATTER HARBOR/AUKE BAY PROCEDURES: All companies utilizing this location will be aware of times when congestion into and out of Statter Harbor will be at peak level. Dispatchers, captains and drivers will assist in promoting efficient traffic flow in the area by managing vehicle and vessel movements in a courteous manner and by yielding to other vehicles/vessels and users as necessary. All companies will send designated trainers and lead personnel to a pre-season meeting to go over the most current Statter Harbor Vehicle and Vessel Procedures. All companies agree to abide to the best of their ability with these procedures.
- 5. **TRAFFIC FLOW:** Drivers agree not to impede normal traffic flow by slowing down or stopping for sightseeing opportunities anywhere within the City & Borough of Juneau. Drivers will be especially attentive not to slow down or stop, when transiting Glacier/Willoughby Avenue between 10th Street and the State Museum/Egan Drive, or along South Franklin Street.
- **6**. Taxis, Crew Shuttles, and Pedi-Cabs should avoid stopping in the roadway, even when flagged for a fare. Vehicles should attempt to stop out of the flow of traffic to prevent congestion in the area.
- 7. Drivers attempting to accomplish a "quick drop-off" using the curbside lane adjacent to the Marine Park Plaza should pull completely off the roadway so as not to block traffic on Egan Drive. Vehicles should not pull over or park in a manner that blocks the entrance to Marine Park.
- **8**. Drivers should pay special attention when traveling southbound past Marine Park not to block the parking garage exit when other vehicles have stopped for the crosswalk ahead. Try to stop short of the exit when traffic is backed up so cars may still exit the garage.
- 9. 12TH STREET & CALHOUN AVENUE/COPE PARK: All operators agree to eliminate the use of buses, mini-buses, and tour vans on 12th Street/Calhoun Avenue unless required by a CBJ traffic revision. Cope Park should not be used by tour operators.
- **10. EMPTY TOUR VEHICLES:** Drivers of empty tour vehicles agree to avoid looping through downtown on Franklin/Front Street or on Shattuck Way unless transiting to a drop-off or pick-up destination in the immediate vicinity.
- 11. FRANKLIN STREET: Drivers who miss a loading space at the Alaska Steamship Wharf/Marine Park agree to use the roundabout intersection in front of the parking garage, turn around and return to the Steamship Wharf/Marine Park via a left turn into this staging area OR via Willoughby and Whittier Avenue. To avoid congestion, drivers agree not to use Franklin Street as a shortcut when returning to the Steamship Wharf.

- 12. FRANKLIN/MAIN CORRIDOR: As a phased in approach, operators of buses and mini-buses should avoid using Franklin Street north of the Red Dog for any tour activity. Companies that presold city tours that include the downtown core for 2019 may take a year to phase into compliance if absolutely necessary. Operators will minimize future congestion on Franklin Street through downtown and Main Street by not adding this routing to new tours or including in current tour descriptions
- 13. VEHICLE FLUIDS AND EMISSIONS: Drivers of ALL VEHICLES agree to monitor any engine oil and/or fluid leaks and excess emissions when operating throughout the Juneau road system. This includes monitoring at all staging/loading zones and docks downtown, as well as venues such as, but not limited to the State Museum, Mendenhall Glacier, Statter Harbor, Mayor Bill Overstreet (Whale) Park, Brotherhood Bridge Photo Lookout, Homestead Park on Douglas Island, Shrine of St. Therese, and Juneau International Airport. Should any vehicle exhibit a leak of a substantial nature or visible emissions in excess, the operator should be prepared to immediately pull the vehicle from service until repaired.
- **14. ENGINE IDLING:** Drivers of ALL VEHICLES agree to turn engines off at every reasonable opportunity when loading and unloading passengers and/or when staging in the various loading zones, staging areas and tour venues throughout the CBJ. This includes all passenger and crew shuttle operations and "quick drop-offs" accomplished at Marine Park and the Columbia (Tram) Lot. Vehicles should not sit with engines idling while actively loading, unloading, or waiting for passengers to arrive. Engines should be started only when the vehicle is ready to move, and thereafter, only when the vehicle is in motion or in traffic. Note that the State Museum, Juneau Ranger District, and all downtown docks require companies to turn off engines at these facilities as part of a company's permit to operate.
- **15. TRANSITING RESIDENTIAL STREETS:** Drivers agree to avoid transiting residential streets within the City and Borough of Juneau unless conducting a specific pick-up or drop-off in the immediate vicinity. This includes, but is not limited to 1st Street in Douglas and Riverside Drive in the valley.
- **16. WEST JUNEAU:** All drivers should avoid conducting tours on Blueberry Hill and Pioneer Avenue. This includes taxi companies.
- **17. LEFT TURNS:** Drivers of motorcoaches and full size buses departing the Seadrome Building and Goldbelt Hotel agree not to make left turns onto Egan Drive.

When traveling northbound on Marine Way, and attempting to make a legal left turn into the Alaska Steamship Wharf loading/unloading zone (Marine Park Plaza), drivers of all vehicles should be mindful of traffic behind them. If this left turn is not possible to make without causing a considerable delay of traffic (numerous vehicles) behind them, drivers should proceed and return to the Alaska Steamship Wharf via Willoughby and Whittier Avenue.

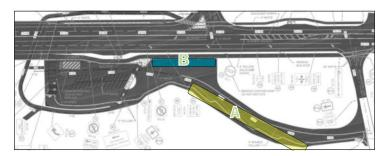
- **18. USE OF LEFT LANE ON EGAN DRIVE:** Operators of ALL VEHICLES (regardless of size) will avoid driving in the left lane on Egan Drive except when turning left, setting up for a left turn, or overtaking unusually slow traffic traveling in the right lane.
- **19. USE OF LEFT LANE DOWNTOWN:** When exiting downtown, ALL VEHICLES will make every effort to move into the right lane by the time they reach Centennial Hall, unless they are setting up for a left turn.
- **20. SANDY BEACH, TWIN LAKES, AUKE REC, COPE PARK:** Drivers agree not to use Sandy Beach, Twin Lakes, Cope Park or Auke Bay Recreation Area as tour destinations.
- **21. ADA ZONES NOT FOR STAGING:** Drivers utilizing equipment with a wheelchair lift will use the designated ADA zones only for active loading and unloading and not for staging of vehicles.





- 22. SAFETY WHEN BACKING: All motorcoaches, buses, mini-buses, and trolleys will take special care when backing out of the loading/unloading zones at the Alaska Steamship Wharf, the AJ Dock, the Cruise Ship Terminal, and the Franklin Street Dock. All companies will assign a representative on site to assist with traffic flow and backing procedures during the first four (4) hours of tour operations at each staging facility. Operators should also provide a backer during their own peak hours of operations throughout the day at each location. As well, when preparing to back, drivers should be aware of the back-up beepers and the sound they make, and should strive to spend as little time as possible in reverse. Drivers should only shift into reverse when they are ready to commence backing to minimize beeper sounds.
- **23. IMPEDING PEDESTRIAN TRAFFIC:**Taxis and Crew Shuttles will refrain from impeding or slowing traffic by stopping along sidewalks in downtown to pick up or drop off passengers.
- 24. SAFETY ON ROADWAYS: Drivers will take caution when encountering pedestrians, cyclists, and animals on narrow roadways, bike lanes and school zones throughout the borough and companies will take this into consideration during their driver training programs. Drivers should strive to operate in a manner which exhibits common courtesy throughout their daily travels. Operators who transit Thane Road recognize the potential hazards associated with its being a narrow roadway with uneven surfaces, and will take extra precautions to avoid joggers and cyclists when transiting the area.
- 25. Drivers utilizing Thane Road for tours, transfers, and charters should be aware that Thane Road has a somewhat uneven road surface that may require vans and minibuses to transit the area at a slower rate of speed than the typical passenger car. Should these slower speeds result in congestion and a back-up of traffic, drivers are asked to utilize the next available "vehicle pullout" to allow other vehicles to safely pass.
- **26.** In the interest of safety, all operators agree to promote a hands-free only cell phone policy when their drivers are operating a vehicle except in the case of an emergency.
- **27**. Drivers will refrain from texting/emailing on their mobile phone while operating a vehicle as doing so is a misdemeanor.
- **28.** Drivers of all tour vehicles, regardless of size agree to drive with headlights "ON" in order to increase visibility of their vehicles to others and thus, promote safety on the roadways.
- **29. TROLLEY OPERATIONS:** Drivers agree not to impede traffic and to maintain a safe travelling speed. Drivers agree to be mindful of the use of the Trolley bell and PA system outside volume.
- **30. RESOURCE SCHEDULING:** Operators agree to assign vehicles to scheduled tours and transfers in a manner which efficiently maximizes the use of all vehicles on duty. The number of vehicles and type of equipment will be assigned to a tour or transfer based on the capacity needs on a given day. Operators will collaborate with partners/vendors to find opportunities to minimize the number of vehicles on the road whenever possible.
- **31. TRAINING OF SCHEDULERS:** Operators will train all schedulers to take advantage of synergies that are present in the Juneau tourism transportation industry. Schedulers should strive to better serve their constituents and community stakeholders by minimizing vehicles on the road whenever possible.
- **32. CROSSING GUARDS:** TBMP Crossing Guards will be positioned in strategic locations in order to promote safety and facilitate vehicle and pedestrian movement throughout the downtown corridor. TBMP members should be mindful of their presence and obey their instructions.
- **33. MENDENHALL LOOP ROAD:** Drivers agree to transit Mendenhall Loop road in a safe manner and at a consistent speed, taking into consideration traffic rules and neighborhood sensitivity along this road. Drivers should maintain a consistent speed as much as possible to minimize any engine acceleration (revving) noise and increased emissions associated with inconsistent speed. This is especially true outbound to the glacier just past Back Loop Road.

34. USE OF BROTHERHOOD BRIDGE PARKING LOT Tour companies agree not to use the Brotherhood Bridge parking lot for staging unless absolutely necessary for their operations and agree not leave their vehicles unattended while in the lot. Companies utilizing coaches larger than 30 feet agree to park in the curbside spaces along the lot's access drive. Companies utilizing airporter style vehicles and/or Sprinters agree to park in the spaces to the back of the lot to allow smaller vehicles access to the central angled parking area (see below).



Tour operators agree to not allow Drivers to leave vehicles unattended while parked at Brotherhood Bridge, and refrain from using the lot for staging unless absolutely necessary for their operations.

- **A.** Tour companies that operate coaches longer that 30 feet will use the designated pull outs along the Brotherhood Bridge access drive for expediting guests that are either visiting the view point or transiting from Mendnehall River. Drivers who are using the lot for staging should yield to those transporting guests when at all possible.
- **B.** Tour companies that operate smaller cutaway or airporter vehicles should park in spaces near the entrance to the main parking lot as a first resort. Those Drivers using the lot for staging should yield to operators transporting guests.

Vans and taxis may use the main lot, but should relocate to area ${\bf B}$ on days when the public use of the main lot is heavy.

Agreements Regarding Flightseeing (Helicopter & Fixed Wing)

Flightseeing operations are subject to Federal Aviation Administration (FAA) regulations and operational requirements. Guided glacier landing trips are also subject to US Forest Service permit requirements. Although the following guidelines are designed to minimize noise, safety and flight operations take precedence over noise abatement procedures. Flightseeing operators have signed a Letter of Agreement (LOA) in conjunction with the FAA addressing operational routes and procedures. To learn more, a website link to the LOA may be found at: www.juneau.org/tourism. Operators will conduct preseason training in a manner which emphasizes these guidelines.

- **35. ROUTES & AIRCRAFT IDENTIFIERS:** Operators agree to provide the following to the CBJ who will make the information available to interested members of the public:
 - established flight routes
 - common factors influencing route choice, such as weather, turbulence and traffic
 - aircraft colors or other distinguishing characteristics useful in identifying individual operators
- **36. ALTITUDE:** Operators follow voluntarily agreed-upon routes for tour flights and maintain minimum altitudes of 1,500 feet for helicopters and 1,000 feet for floatplanes operating above residential areas, except during take-off, landing or when deviations are required by weather, traffic, or the Air Traffic Control Tower.





- **37. FLY NEIGHBORLY:** Helicopter operators agree to conduct flightseeing tours in accordance with the Helicopter Association International (HAI) Fly Neighborly Program. The Fly Neighborly Program is a voluntary noise reduction program designed to be implemented worldwide by local helicopter operators, large and small. Operators will train all pilots on the Fly Neighborly Program with regard to its application to local operations. Additional information on this program can be viewed on the HAI website—www.rotor.com.
- **38. OPERATING TIMES:** Operators agree not to schedule glacier flightseeing and tour departures before 8 am or after 7 pm and to complete all tour flights by 9 pm. Operators agree to minimize tour support operations outside these hours. Non-tour operations will occur outside these hours as our community is uniquely dependent on commercial fixed-wing and helicopter operations. Operators agree to take the same care to minimize their impacts during non-tour flight operations.
- **39. LOW USE ZONES:** Operators agree to maintain "low use zones" in the Perseverance/Granite Creek Basin, Peterson Trail/Lake, the Eagle River/Eagle Glacier Cabin, and the John Muir Cabin areas. "Low use zones" are identified as areas where direct overhead tour flights are avoided (weather permitting).
- **40. WILDLIFE VIEWING:** Operators conducting air tours within CBJ boundaries agree to minimize impacts to backcountry users and wildlife. Operators will not circle, hover, harass or decrease altitude for wildlife viewing. Flightseeing operators also agree to avoid key mountain goat kidding areas at appropriate times.

Agreements Regarding Walking, Hiking, Bicycling & Zipline Tours

Commercial use of public trails is permitted by the CBJ Department of Parks & Recreation (11 CBJ AC 01.010–01.100 — Commercial Use of Parks and Recreation Facilities and Trails), by the US Forest Service, and by Alaska State Parks. Operators may hold commercial permits for the following trails: Perseverance Trail System, Upper Mt. Roberts (above tram), East Glacier, West Glacier, Moraine Ecology, Nugget Falls, Glacier Nature Loop, Rainforest Trail, Amalga Meadows Beach Access (SAGA Beach), Auke Lake Launch Ramp Access, Powerline Trail (near Gladstone St.), Tolch Rock, Sunshine Cove Beach Access, Ernest Gruening State Park, Trail of Time, and Treadwell Historic Loop Trail. Operators will conduct pre-season training in a manner which focuses on and emphasizes these guidelines.

- **41. TOURS DURING COMMUTE HOURS:** Operators agree not to conduct downtown walking tours on Calhoun Avenue during morning and afternoon commute hours (7:30–8 am and 4:30–5 pm).
- **42. USE OF BIKE PATHS:**Operators agree to use bike paths along Glacier Highway, Fritz Cove Road, Back Loop and Loop Roads, Glacier Spur Road, and other destinations within CBJ, and to instruct clients to ride single file. Operators agree not to use the walking path immediately along the Twin Lakes shoreline for tours.
- **43. FISH CREEK ROAD:** Cycling guides agree to instruct guests to ride single file in the bike lane unless the lane is blocked by a parked vehicle or other roadside obstruction. A guide will always be in the lead to make sure that guests descend the hill at a safe speed.
- **44. INSTRUCTIONS TO YIELD:** Cycling guides agree to instruct clients to safely yield to other users on commercially used bike paths whenever possible.

- **45. TRAILHEAD PARKING:** Operators agree to use trailhead parking in a courteous and responsible manner and to pay special attention to independent users. If utilizing the Brotherhood Bridge Photo Lookout area as a photo stop, operators will not encourage visitors to use the trail unless the operator has a permit to do so.
- **46. IDENTIFIERS FOR TOUR GUIDES:** Operators agree to ensure tour guides are easily identifiable and that company names are visible on guides' attire and company vehicles.
- **47. YIELD TO OTHER USERS:** Guides agree to instruct clients to yield to other users on commercially used trails.
- **48. TRAIL CONDITION REPORTS:** Operators agree to report trail conditions and trail abuse to appropriate regulatory agencies.
- **49. LITTER REMOVAL:** Operators agree to remove litter (tour and non-tour related) from permitted trails on a regular basis.

Agreements Regarding Cruise Ships

Visible stack emissions are regulated by the Alaska Department of Environmental Conservation under the Marine Vessel Visible Emission Standards (18 AAC 50-.070). (See attachment B)

- 50. P.A. ANNOUNCEMENTS, SIGNALS and OUTDOOR ENTERTAINMENT: Cruise Line Agencies, CLIA Alaska and individual cruise lines will continue to work to minimize vessel announcements, whistle signals, and outdoor entertainment (movies and use of music, bands or DJ) while docked or anchored in Juneau Harbor. Cruise ships are also asked to monitor their outside speakers, announcements and entertainment on approach to and departure from Juneau. Ships will keep outside speakers turned "off" or down until they are well past the homes along Gastineau Channel. "Dupont" at the south end of Gastineau Channel should be used as a marker point where outside speakers should be turned off inbound and remain off until at this point outbound. Cruise Line Agencies and cruise lines will ensure that the shipboard staff understands the importance of this specific guideline. Certain signals and announcements are necessary and required by the US Coast Guard or are necessary for safety reasons. See attachment C for a discussion and explanation of the use of ships' whistles.
- **51. EMISSION STANDARDS:** All cruise vessels agree to comply with the Marine Vessel Visible Emissions Standards (18 AAC 50-.070) and take all available and reasonable steps to minimize visible stack effluents while in port.
- **52. VESSEL EMISSIONS:** All cruise vessels agree to take any other proactive steps feasible to manage visible emissions, especially on days when the downtown area might be under an air quality alert.
- **53. COURTEOUS USE OF VESSEL FLOATS:** Cruise ship tender operators agree to use the Port Field Office Float and the Intermediate Vessel Float in a safe and responsible manner and to pay special attention to other users. Tender operators also agree to minimize their wake in the harbor, especially in the vicinity of floatplanes and kayaks and to operate in a manner which exhibits common courtesy to others.
- **54. LITTER:** In an effort to keep our streets clean, ships' crew and passengers will be asked to utilize trash containers and cigarette ash trays rather than discarding trash and cigarette butts on the ground. The CBJ Harbor Department and private dock owners and other businesses will be asked to insure that there are adequate receptacles throughout downtown Juneau to discard smoking material. Additionally, crew are asked not to congregate or smoke within 10 feet of the front door of any business.






Agreements Regarding Docks, Harbors, the Airport & all CBJ Staging Areas

Docks and harbors are regulated under the CBJ Administrative Code (05 CBJ AC 10.010- 10.090–Docks and Harbors). Operators will conduct pre-season training in a manner which emphasizes these guidelines.

- 55. COURTEOUS USE/LITTER REMOVAL: Operators agree to use docks, harbors, loading ramps, the airport, all CBJ staging areas and related parking facilities in a courteous and responsible manner, and to pay special attention to other users. Operators also agree to remove tour and non-tour related litter when frequenting these areas.
- **56. SPECIAL EVENTS:** Companies agree to pay extra attention when operating during special events including Salmon Derby, Celebration, and the Fourth of July.

Agreements Regarding Marine Tour, Sightseeing and Sportfishing Operators

57. IMPACTS TO COASTAL ZONES: Marine tour operators and charter/sportfishing operators will take all available and reasonable steps to minimize impacts to coastal residents and other vessel operators. In particular, vessel operators will strive to minimize the impacts of their wake on other watercraft, docks and beaches throughout the CBJ coastal waterways, including popular crabbing and recreational boating grounds. Additionally, these operators agree to honor and abide by a voluntary "no wake zone" in the Smugglers Cove/ Spuhn Island/Swedula Island vicinity as outlined in the image appearing on page 22 of this document.



Marine Tour operators, in an effort to minimize wake damage to adjacent property owners in Auke Bay, agree to voluntarily navigate along the centerline of the bay. The proposed centerline is approximate to a line from the white speed buoy to the south end of Coughlin Island. Captains of vessels will agree to remain as close to this proposed centerline as practicable and as depicted in the adjacent image. Operators are reminded of their responsibility to maintain a safe speed

at all times and nothing in this voluntary guideline removes the duty to follow established rules of the road.

- **59.** Marine tour operators agree to monitor the volume and use of their onboard PA systems and outside speakers in a manner which reduces the impact on local residents and recreational boaters.
- 60. Marine Operators will follow all applicable federal regulations regarding marine mammal viewing. For the most current information on this see: www.fakr.noaa.gov/ protectedresources/mmv/guide.htm— 50 CFR 216.11 states the federal regulations governing the taking and importing of marine mammals. (See attachment "H")
- **61.** When two or more vessels are positioned in close proximity to wildlife they are viewing, and the intention of the other vessels is not obvious, all vessel operators agree to coordinate their movements by radio to reduce the potential for causing disturbance to the wildlife.
- **62.** If a vessel captain or crew member believes they have observed TBMP guidelines not being followed, they agree to document the specifics (using the TBMP Internal Observation Form) and report to their shore side management. Shore side management shall determine whether it is appropriate to contact the owner/manager/operator of that vessel.
- **63.** Time spent by marine operators observing a specific whale or specific group of whales should not exceed 30 minutes within a 2-hour time span on any particular tour or charter. Vessels should refrain from revisiting the same whale or group of whales within that two (2) hour period.
- **64. VESSEL ENGINE IDLING:** ALL marine vessel operators (including charter fishing captains) agree to minimize engine idling at every reasonable opportunity. This includes loading and unloading of passengers and/or when standing-by in the various vessel loading zones throughout the CBJ. In the

- interest of reducing emissions, whenever it is deemed safe and prudent by vessel captains, engines should be turned off. Engines should not be started until the vessel is making ready to get underway.
- **65.** For all companies that may engage in whale-watching in the Juneau area as part of their marine activities, at least one representative shall agree to attend annual NOAA or NMFS wildlife viewing training scheduled to occur in Juneau and will pass that information on to their respective management for training purposes.



Vessel operators should not utilize the Indian Island passage as a short cut into and out of Auke Bay at cruising speed. The area should be considered a "no-wake" zone to provide a safer environment for local residents and boaters in this area.

67. When transiting on the water throughout the CBJ, marine tour, whale-watching, and sportfishing operators agree to maintain whenever possible, a 200-yard distance from boats that are actively fishing in order to reduce the impact of wake on those vessels. Transiting is defined as passing at a speed that creates a wake.

Agreements Regarding Restaurants and Hospitality Businesses

- **68.** Businesses will be responsible for sweeping the sidewalk immediately in front of their establishment, will pick up and properly dispose of all litter into the proper receptacle, and will avoid sweeping litter into the street (as the street sweeper may already have made their rounds).
- **69.** Businesses and their employees will strive to be good ambassadors of the community with knowledge of the locations of public amenities such as post office, bus stops, museums, restrooms, and government buildings.

Agreements Regarding Shoreside Tour Brokers

- **70**. Tour Brokers will not interfere with sales activities or operations of other tour brokers.
- **71.** Tour Brokers will be responsible for the space immediately around their vending area and will pick up and properly dispose of all litter accumulated there during the course of their activities.
- **72.** Tour Brokers will not engage in hawking or any disruptive, loud behavior.
- **73.** Tour Brokers agree not to smoke in their booth and/or when working with customers.
- **74.** Tour Brokers will only distribute written information when a customer requests—no handing out of flyers or leaflets in or around the sales area.
- **75.** Tour Brokers will have informed knowledge of products sold and will refrain from giving false information.
- **76.** Tour Brokers will agree to practice good standard business ethics by not disparaging or making negative comments concerning other businesses.
- **77.** Tour Brokers will strive to be good ambassadors of the community with knowledge of the locations of public amenities such as post office, bus stops, museums, restrooms, and government buildings.
- **78.** Tour Brokers will avoid displaying misleading signage or advertising.

Agreements Regarding Downtown Retail Businesses

79. Merchants will be responsible for sweeping the sidewalk immediately in front of their establishment, will pick up and properly dispose of all litter into the proper receptacle, and will avoid sweeping litter into the street (as the street sweeper may already have made their rounds).





- **80.** Merchants will not place their business' accumulated daily refuse into street-side, public CBJ refuse containers. They should secure their own agreement with a contracted container service.
- **81.** Merchants and their employees will avoid handing out flyers or leaflets outside of their place of business.
- **82.** Merchants and their employees will not engage in sidewalk hawking or any other disruptive or aggressive physical behavior in order to get potential customers into their place of business.
- **83.** Merchants and their employees who may smoke on the sidewalk in front of their businesses agree to utilize the proper receptacles for disposing of cigarette butts.
- **84.** Merchants will avoid displaying misleading signage or advertising and agree not to post stickers or signage in their windows indicating "cruise ship preferred or guaranteed shopping venue."
- **85.** Merchants and their employees will at all times agree to practice good standard business ethics by not disparaging or making negative comments concerning other businesses.
- **86.** Merchants and their employees will strive to be good ambassadors of the community with knowledge of the locations of public amenities such as post office, bus stops, museums, restrooms, and government buildings.
- **87.** Merchants will avoid boarding up or taping brown paper or newspaper to their windows when closing in the off-season. Merchants are encouraged to utilize some sort of economical and decorative paper (wrapping paper, etc) in an attempt to "brighten up the look" of a business closed for the winter.
- **88.** Merchants should follow the CBJ Historic District requirements to the best of their ability and consider where possible and economical, keeping display windows lit (LED lighting) and/or their outside awning lights on or on motion sensors in order to keep windows and sidewalks lit after dark to promote safety and a welcoming feel to downtown during the winter months.

General Agreements for All TBMP Participants

- 89. TRAINING: Participants agree to train all relevant employees on the program objectives and practices and to conduct periodic training sessions for employees hired mid-season. Participants will train employees and strive to conduct business in a manner which exhibits common courtesy throughout the season. Employees of participating businesses will be required to sign a "TBMP Employee Partnership Agreement" certifying that the employee has read, understands and agrees to abide by the Tourism Best Management Practices guidelines applicable to his/her job description. See attachment "D" and "E" for examples.
- **90. CONTACT NAME:** Participants agree to provide the CBJ and TBMP Hotline administrator with a contact name, telephone number, fax number and email address.
- **91. WORK SESSIONS:** Participants agree to participate in periodic work sessions to discuss progress made in attaining program goals.
- 92. RESPONSE TO TBMP HOTLINE: An important ingredient towards a successful TBMP program is consistent, respectful, and prompt responses to the tourism hotline messages. Participants agree to respond within 3 business days to calls and emails received directly and via the Tourism Best Management Practices Hotline as long as callers provide sufficient details to allow businesses to address the issue. Participants also agree to copy the TBMP Hotline Administrator as to the result of their interaction with the caller. Callers will be asked to communicate as much information as possible, including name of participant business, description of the aircraft, watercraft, or vehicle, vehicle number if possible, and date and approximate time of observation. Callers will also be asked to leave a name, phone number, and/or email address so the participants may respond. Callers are also encouraged to provide positive feedback via the hotline to recognize participants who are making a difference by following the guidelines and operating their business in a courteous and neighborhood-friendly manner.

- **93. SELF-MONITORING:** All participants agree to improve their self-monitoring efforts by actively utilizing the TBMP Internal Observation Form to directly contact a company who may not be observing the TBMP guidelines. These actions honor the spirit of TBMP and ultimately help all companies reduce tourism impacts in the community.
- **94. ONGOING TRAINING FOR EMPLOYEES:** Businesses agree to provide ongoing (mid-season) training and coaching for their employees, in an effort to reinforce compliance with the guidelines that pertain to their particular operations.
- **95. RECYCLING:** All TBMP members are strongly encouraged to commit to a recycling program which is effective for their individual size and type of business. Note that all commercial entities must have a recycling permit; information can be obtained at https://beta.juneau.org/engineering-public-works/recycleworks/recycling.
- 96. All businesses will agree to dispose of and secure trash in a manner which does not attract wildlife.
- **97.** Accessibility: Recognizing that the number of visitors arriving in Juneau each year with limited mobility and/or visual or hearing impairments is increasing, TBMP members are encouraged to focus forward in order to find "best practice" objectives which may assist in providing these visitors with a quality experience. To that end, here are some recommendations shared by SAIL (SE Alaska Independent Living) that businesses might consider in preparing to respond to this expanding market.
 - Businesses could consider how best to make accommodation for customers with limited mobility and/or a visual or hearing impairment, as appropriate to their operation.
 - Businesses could post information concerning their tour/venue accessibility on-line, or otherwise make it readily available to those seeking details (i.e. how many steps? how long a walk? are necessary service companions given complimentary space?).
 - Businesses should consider training all front line employees in accessibility awareness, with focus on how best to accommodate requests for various types of assistance (mobility, hearing, visual, etc.), how to provide good customer service to those with disabilities or impairments, and when to seek additional help in doing so.
- **98**. All tour operators stopping at Mayor Bill Overstreet (Whale) Park and whose driver and/or guide are getting out of the vehicle with tour passengers (providing narrative or guide services on the site) will require a permit to do so.

Program Contacts

Participating businesses are responsible for managing this program and for promoting its objectives through a variety of means. These may include press releases, public service announcements, brochures, newspaper inserts, additional print media, and other appropriate means. This may also include contacting other businesses who have not signed on to the program and encouraging them to join with other visitor industry businesses. The CBJ supports and endorses the Tourism Best Management Practices program, and encourages all to participate.

Kirby Day, (primary industry contact)

Princess Cruises/Holland America Group

c/o Travel Juneau, 800 Glacier Avenue #201, Juneau, AK 99801

Phone: 907-364-7250 / Email: kday@hagroup.com


CBJ Website: www.juneau.org/tourism / **TBMP Website:** www.tbmp.info

TBMP Hotline

Email: hotline@traveljuneau.com

Phone: 907-586-6774





ATTACHMENT A: Commercial Passenger Vehicle Code

In addition to the voluntary guidelines above, drivers are required to follow CBJ commercial passenger vehicle codes and traffic laws, which include the following:

- **1.** Drivers will not park, stop vehicles or disembark passengers on bridges throughout CBJ, including but not limited to Salmon Creek, Montana Creek and Brotherhood Bridges {CBJ 72.02.360(a)(1)(g)}.
- **2.** Drivers will not block designated bike paths {CBJ 72.02.400}.
- **3.** Drivers will pay special attention to crosswalks throughout CBJ and must stop for pedestrians using crosswalks {CBJ 72.02.155}.
- **4.** Drivers will use Basin Road in a safe and responsible manner and adhere to the speed limit of 10 m.p.h. {CBJ 72.02.275(a)}.
- **5.** Drivers will use appropriate loading and unloading zones {CBJ 72.12.045, 050, 060}.
- **6.** Drivers are prohibited from making U turns unless otherwise noted {CBJ 72.10.095}.

ATTACHMENT B: Marine Vessel Visible Emission Standards (18 AAC 50.070)

Within three miles of the Alaska coastline, visible emissions, excluding condensed water vapor, may not reduce visibility through the exhaust effluent of a marine vessel by more than 20 percent except as follows:

- 1. while at berth or at anchor, visibility may be reduced by 20 percent for periods aggregating no more than
 - a three minutes in any one hour; and
 - b an additional three minutes during initial startup of a vessel; for purposes of this subparagraph, "initial startup" includes the period during which a vessel is testing equipment in preparation to casting off or weighing anchor;
- **2.** during the hour immediately after weighing anchor or casting off, visibility may be reduced under one, but not both, of the following options:
 - a. visibility may be reduced by up to 40 percent for that entire hour; or
 - **b** . visibility may be reduced by up to 100 percent for periods aggregating no more than nine minutes during that hour;
- **3.** during the hour immediately before the completion of all maneuvers to anchor or make fast to the shore, visibility may be reduced under one, but not both, of the following options:
 - a. visibility may be reduced by up to 40 percent for that entire hour; or
 - **b** . visibility may be reduced by up to 100 percent for periods aggregating no more than nine minutes during that hour; and
- **4.** at any time not covered by (1)–(3) of this section, visibility may be reduced by up to 100 percent for periods aggregating no more than three minutes in any one hour.

ATTACHMENT C: The Sounds of a Port

Included as part of the operating procedures of any large vessel is the need, requirement, and ability to signal other vessels in the area of their position (in areas of restricted visibility) and of their intentions (when under way, or getting under way). These signals are required for safe navigation. In addition, many small vessel operators may not have or may not consistently monitor their VHF radios. Therefore, the only way for large vessels to communicate (regardless of visibility issues) is via sound signals. This is a common practice in the maritime industry around the world.

The USCG regulations require vessels to use their whistles to signal when they are in an area of restricted visibility, which is defined as "any condition in which visibility is restricted by fog, mist, falling snow, heavy rainstorms, sandstorms, or any other similar causes."

The USCG defines ship's whistle as any sound signaling appliance capable of producing the prescribed blasts and which complies with the specifications in Annex III to these Regulations.

This whistle must meet USCG specifications for audibility. For vessels 200 meters in length or more, which encompasses most large cruise ships calling in Juneau, the sound must produce 143 db of sound 1 meter from the whistle in the direction of maximum intensity, and be audible for 2 nautical miles in the direction of maximum intensity. This is why a ship's whistle may sound quite strong if one is positioned directly in front of the ship.

Regulations require ships to signal under the following circumstances:

- 1. When making way astern, day or night, ships are required to sound three short blasts on the ship's whistle to announce their intention of going astern. This is why a ship will signal with three short blasts (day or night) when departing the port and coming off the dock with engines operating astern.
- 2. When conducting an USCG Safety of Life at Sea drills or inspections, the ship is required to sound 6 short blasts and one long blast on the ship's whistle to initiate the drill or inspection. During the drill, certain signals may also be used to announce lowering of the lifeboats or all clear. During such drills and inspections, ships are required to use all ship's public address systems, including inside and outside speakers. The intention in every case is to conduct a drill or inspection as if the exercise is an actual emergency event, which requires ships to use the full complement of signaling capabilities a vessel would have at its disposal during a real emergency.

Finally, there are other times when a ship will use its whistle and/or public address system to ensure safe navigation, or for other safety or emergency reasons that may occur onboard ship.

The cruise industry is keenly aware of the sensitivity of some Juneau residents to the sounds of these signals and procedures, and will continue to minimize unnecessary use of the ships' whistles and outside public address speakers.

(For more detailed information, reference "International Regulations for Prevention of Collisions at Sea, 1972 (72 COLREGS) http://www.uscg.mil/vtm/pages/rules.htm)

ATTACHMENT D: TBMP Employee Agreement (sample #1)

TEMSCO Helicopters, Inc.


TBMP Employee Partnership Agreement

As an employee of TEMSCO Helicopters, Inc. in Juneau, I certify that I have read and fully understand the attached Tourism Best Management Practices (TBMP) program.

In an effort to demonstrate my personal commitment to make the visitor season as enjoyable as possible for visitors and local residents alike, to the best of my ability, I will honor the guidelines as outlined in this program. Further, I will convey to my fellow employees in the visitor industry the importance of operating our businesses in a manner that is both responsible and sensitive to neighborhood concerns.

Employee Signature	Date
1 7 3	
Employee Signature	Date
Employed dignature	Dato
Supervisor/Trainer Name	
Caparition, name Hame	





ATTACHMENT E: TBMP Employee Agreement (sample #2)

COASTAL HELICOPTERS, INC.

TBMP Employee Partnership Agreement

As an employee of Coastal Helicopters, Inc. in Juneau, I certify that I have read and fully understand the attached Tourism Best Management Practices (TBMP) program.

In an effort to demonstrate my personal commitment to make the visitor season as enjoyable as possible for visitors and local residents alike, to the best of my ability I will honor the guidelines as outlined in this program. Further, I will convey to my fellow employees in the visitor industry the importance of operating our businesses in a manner that is both responsible and sensitive to neighborhood concerns.

Employee Name Printed	Employee Signature	Date
Employee Name Printed	Employee Signature	Date
Employee Name Printed	Employee Signature	Date
Employee Name Printed	Employee Signature	Date
Employee Name Printed	Employee Signature	Date
Employee Name Printed	Employee Signature	Date

ATTACHMENT F: TBMP Internal Observation Form

TBMP Participant,


A staff member has reported an instance that may have been out of compliance with one or more of the guidelines established in the TBMP program. The following is a brief description of the observed activity. Please complete the bottom portion of this form and return it to us as verification that you are aware of the situation.

To further improve the outcome of TBMP, the assistance of the staff of all participants has been enlisted to watch not only their company's operations, but operations throughout the industry. We can be stronger by helping each other.

Don't hesitate to call our owner/manager to discuss this issue further. If any of our operations were viewed to be possibly out of compliance we hope that you would extend us the same courtesy of communicating similar information.

Thank you, and again, don't hesitate to contact our owner/manager for clarification.

Date of observed activity:	Time:	am / pm
Observed activity:		
Signature of Manager of observed company		
Phone		
Email	Email Report to: hotline@tr	aveljuneau.com
Participant explanation:		
Corrective action taken (if necessary):		
Signature of Manager of observed company		
Phone		
Email	Email Report to: hotline@tr	raveljuneau.com





ATTACHMENT G: TBMP Air Operator Letter of Agreement

Juneau Commercial Operators Letter of Agreement

Airspace Users-Juneau, Alaska and Vicinity

Juneau Airspace Letter of Agreement Revision Number 22

Effective Date: May 1, 2019

LETTER OF AGREEMENT

Airspace Users—Juneau, Alaska and Vicinity

This letter of agreement is entered into for the purpose of establishing safe operating practices in the Juneau Airport Class D surface area and the uncontrolled airspace in the geographic areas surrounding Juneau, Alaska to include, (1) the Juneau Icefield and its glacier drainages, (2) Gastineau Channel and Taku Inlet to include the Taku Glacier ice field, and (3) Lynn Canal, Glacier Bay and Cross Sound/Icy Strait as described in Appendices A, B, C, and D to this agreement.

The intent is to ensure horizontal and vertical separation of aircraft, and to ensure aircraft on common routes are on the same radio frequencies. These routes and procedures are designed to include commercial aircraft operations (air carriers and tour operators), both fixed and rotary wing, special use operations (para-gliders, powered and non-powered parachutes), general aviation, and military users.

The methods employed include preferred routes, primary and secondary reporting points, specific radio frequencies, frequency changeover points, and specific altitudes for specified direction of flight at traffic conflict areas.

The procedures in this agreement are based on effective procedures developed over years of use by local commercial operators. The topography and prevailing weather surrounding Juneau, Alaska channels aircraft into common routes, creating potential conflicts between aircraft regardless of the type of operation being conducted. The largest concentration of aircraft is comprised of VFR Commuter traffic and air tours. However, all aircraft are geographically restricted to the use of the same routes.

Signature of an aircraft operator to the routes and procedures contained in this Juneau Operators Letter of Agreement (LOA) indicates voluntary compliance, in that while operating on the described routes, these procedures should be adhered to. This does not restrict an aircraft operator from utilizing non-depicted routes. Deviations from this letter of agreement may be made after verbal coordination with other affected parties. This agreement does not relieve aircraft operators and pilots from adhering to Federal Aviation Regulations, or Operations Specifications issued to that company by FAA Flight Standards. It remains a right and responsibility for a pilot to deviate from any procedure if required to ensure the safety of their aircraft, or when weather conflicts require.

Modifications to a specific area procedure will be made via date and numbered revisions to the specific appendix or page, including a signature agreement line for each party to this agreement. This agreement is valid until the end of each calendar year.

A website link to the Letter of Agreement may be found at: www. juneau.org/tourism

ATTACHMENT H: Marine Mammal Protection Act and Endangered Species Act Regulations

MARINE MAMMAL PROTECTION ACT; TITLE 50 PART 216 REGULATIONS GOVERNING THE TAKING AND IMPORTING OF MARINE MAMMALS

50 CFR 216.11 Take Prohibitions


Except as otherwise provided in subparts C, D, and I of this part 216 or in part 228 or 229, it is unlawful for:

- **a** . Any person, vessel, or conveyance subject to the jurisdiction of the United States to take any marine mammal on the high seas, or
- **b** . Any person, vessel, or conveyance to take any marine mammal in waters or on lands under the jurisdiction of the United States, or
- ${f c}$. Any person subject to the jurisdiction of the United States to take any marine mammal during the moratorium.

The Marine Mammal Protection Act prohibits the **TAKE** of all marine mammal species in

U.S. waters. Take means "to harass, hunt, capture, or kill, or attempt to harass, hunt, capture, or kill," and harassment means "any act of pursuit, torment, or annoyance which has the potential to injure a marine mammal or marine mammal stock in the wild; or has the potential to disturb a marine mammal or marine mammal stock in the wild by causing disruption of behavioral patterns, including, but not limited to migration, breathing, nursing, breeding, feeding, sheltering.

Southeast Alaska:							
	Haulout			Latitude			Longitude
	Benjamin Isla	and		58 33.5 N			134 54.5 W
	Biali Rock			56 43.0 N			135 20.5 W
	Biorka Island			56 50.0 N			135 34.0 W
	Cape Adding	ton		55 26.5 N			133 49.5 W
뉼	Cape Cross			57 55.0 N			136 34.0 W
Major Haulout	Cape Ommar	ney		56 10.5 N			134 42.5 W
jor	Coronation Is	sland		55 56.0 N			134 17.0 W
M	Gran Point			59 08.0 N			135 14.5 W
	Graves Rock			58 14.5 N			136 45.5 W
	Lull Point			57 18.5 N			134 48.5 W
	Sunset Island	t		57 30.5 N			133 35.0 W
	Timbered Isla	and		55 42.0 N			133 48.0 W
			во	UNDARIES TO			
"	Rookery	Latitude		Longitude	Latit	ude	Longitude
Major Rookeries	Forrester Island	54 51.0 N	I	133 32.0 W	54 52	2.5 N	133 35.5 W
jor R	Hazy Island	55 52.0 N		134 34.0 W	55 5 ⁻	1.5 N	134 35.0 W
Ma	White Sisters	57 38.0 1	V	136 15.5 W			





TAKE includes feeding or attempting to feed a marine mammal in the wild. Some exceptions for take are made for authorized scientific research and subsistence hunting by Alaska Natives.

ENDANGERED SPECIES ACT; TITLE 50 PART 224 REGULATIONS GOVERNING ENDANGERED MARINE AND ANADROMOUS SPECIES

50 CFR 224.103—Special Prohibitions for Endangered Marine Mammals

- b Approaching humpback whales in Alaska—(1) Prohibitions. Except as provided under paragraph (b)(2) of this section, it is unlawful for any person subject to the jurisdiction of the United States to commit, to attempt to commit, to solicit another to commit, or to cause to be committed, within 200 nautical miles (370.4 km) of Alaska, or within inland waters of the state, any of the acts in paragraphs (b)(1)(i) through (b)(1)(iii) of this section with respect to humpback whales (Megaptera novaeangliae):
 - i Approach, by any means, including by interception (i.e., placing a vessel in the path of an oncoming humpback whale so that the whale surfaces within 100 yards (91.4 m) of the vessel), within 100 yards (91.4 m) of any humpback whale;
 - ii Cause a vessel or other object to approach within 100 yards (91.4 m) of a humpback whale; or
 - iii Disrupt the normal behavior or prior activity of a whale by any other act or omission, as described in paragraph (a)(4) of this section.
 - a (4) Disrupt the normal behavior or prior activity of a whale by any other act or omission. A disruption of normal behavior may be manifested by, among other actions on the part of the whale, a rapid change in direction or speed; escape tactics such as prolonged diving, underwater course changes, underwater exhalation, or evasive swimming patterns; interruptions of breeding, nursing, or resting activities, attempts by a whale to shield a calf from a vessel or human observer by tail swishing or by other protective movement; or the abandonment of a previously frequented area.

ENDANGERED SPECIES ACT; TITLE 50 PART 226 DESIGNATED CRITICAL HABITAT 50 CFR 226.202 Critical habitat for Steller sea lions

(a) Alaska rookeries, haulouts, and associated areas. In Alaska, all major Steller sea lion rookeries identified in Table 1 and major haulouts identified in Table 2 and associated terrestrial, air, and aquatic zones. Critical habitat includes a terrestrial zone that extends 3,000 feet (0.9 km) landward from the baseline or base point of each major rookery and major haulout in Alaska. Critical habitat includes an air zone that extends 3,000 feet (0.9 km) above the terrestrial zone of each major rookery and major haulout in Alaska, measured vertically from sea level. Critical habitat includes an aquatic zone that extends 3,000 feet (0.9 km) seaward in State and Federally managed waters from the baseline or basepoint of each major rookery and major haulout in Alaska that is east of 144 deg. W. longitude. Critical habitat includes an aquatic zone that extends 20 nm (37 km) seaward in State and Federally managed waters from the baseline or basepoint of each major rookery and major haulout in Alaska that is west of 144 deg. W. longitude.

Critical habitat for Steller sea lions Major haulout and major rookeries in Alaska

ATTACHMENT I: 2019 Wilderness Best Management Practices

2019 Wilderness Best Management Practices for Tracy Arm-Fords Terror Wilderness (Including all of Holkham Bay, Tracy Arm, Endicott Arm, and Ford's Terror) (Note: this WBMP document is for informational purposes)

Agreements Regarding Vessel Operators

This program is a cooperative effort between vessel operators and the Tongass National Forest. Initiated in 2008, Wilderness Best Management Practices are intended to minimize the impacts of tourism and vessel operations in the waters adjacent to the Tracy Arm-Fords Terror Wilderness in a manner that addresses both concerns for our natural resources and operators' concerns for safety and passenger service. By actively participating in this voluntary program, operators demonstrate their commitment to a sustainable use of wilderness resources.

The following agreements will advance wilderness values but are not intended to compromise vessel safety.

RESPECT OTHERS: Operators recognize the importance of preserving an authentic Alaskan wilderness experience for all users and agree to the following measures:

- SCHEDULES: As practicable, commercial operators shall make their schedules available and communicate any changes to help minimize potential conflicts with other users. Operators are encouraged to share schedules via the Ship Schedules folder on the WBMP blog and through other means. Cruise ships will list their estimated inbound and outbound bar crossing times in advance on their schedules to help other operators coordinate. If an operator modifies their scheduled itinerary due to ice conditions or other factors, the operator will do their best to inform other users of their revised plans (e.g. via radio, posting on the WBMP blog, using email and/or sat phone). It is in the best interest of all users to have up-to-date itineraries and the most accurate conditions available.
- **FORDS TERROR**: Vessels with more than 250 passengers agree not to enter Fords Terror, including the portion that opens from the north shore of Endicott Arm.
- RECOGNIZE OTHER USERS: Tracy and Endicott Arms, Holkham Bay and Ford's Terror
 experience use from commercial and noncommercial users, including hunters, fishers,
 paddlers, boaters, hikers, photographers, wildlife viewers and wilderness recreationists. In
 order to facilitate the enjoyment and sustainable use of the wilderness area, all motorized
 vessel operators agree to maintain a safe and respectful distance from other users and to
 avoid them whenever possible.
- MINIMIZE IMPACTS: Operators agree to do their utmost to minimize impacts, including
 wakes, noise and operations that might affect paddlers, other boats, and wildlife such as
 bears, nesting birds, and hauled-out seals. A wake is an extension of a vessel's operations
 and can often be reduced by lowering speed. When in proximity to wildlife, motorized
 vessels, non-motorized vessels and sensitive areas, be mindful of wake impacts and strive
 to minimize disturbance. Paddlers acknowledge that use of the marine radio to announce
 their presence will assist motorized vessel operators in achieving these goals.

COMMUNICATE: All operators acknowledge the importance of communication to the success of this agreement and pledge the following commitments:

• **USE MARINE RADIOS** to share pertinent information such as operator intentions and updates on sea and ice conditions. Operators agree to keep communications respectful and concise. Monitor marine radio channels 16/13 and other working channels.





- MAKE SÉCURITÉ ANNOUNCEMENTS prior to crossing bars, rounding blind corners, conducting paddlecraft operations, off-loading/picking-up passengers and when appropriate to preface other navigational safety messages. Doing so will help others adjust to minimize impacts to your operations.
- POST ON THE WBMP BLOG (http://wildernessbmp.pbworks.com/w/page/14933240/ FrontPage) to share schedule changes, ice conditions, provide feedback, or other information and concerns about Tracy Arm-Fords Terror Wilderness. The blog contains a link to request access for new users.
- INFORM OTHER OPERATORS of schedule changes, such as diverting from one Arm to another, cancelling calls altogether, or making significant timing changes, and do so in as timely a manner as possible.
- **ENGAGE IN DISCUSSIONS** about WBMP implementation and improvements.

PRESERVE QUIET: All operators recognize the importance of quiet and solitude and will minimize vessel announcements and signals while in the Tracy Arm-Fords Terror Wilderness. While interpretation of wilderness values and marine ecology for passengers is important, operators agree to limit their outside announcements to preserve wilderness values of others in the vicinity (see Exhibit A). Operators agree to avoid announcements prior to 8:00am whenever possible, to limit the duration of announcements to about 5 minutes, to limit the number of announcements, and to lower the volume of announcements on outside decks to the minimum required for communication and safety. Operators agree to follow the Forest Service's recommended locations for these interpretive announcements (see Exhibit B map). The Forest Service will also attempt to provide alternative methods of interpretation such as brochures, maps, and podcasts. Operators agree not to use whistles, horns or other noisemaking devices except as required for navigational, safety or emergency purposes.

MAINTAIN CLEAN AIR: All vessel operators agree to comply with the Marine Vessel Visible Emissions Standards (18 AAC 50-.070) and take all available and reasonable steps to minimize visible stack emissions while in Tracy Arm-Fords Terror Wilderness. Recognizing that the unusually cold, still air of these glacial fjords can trap persistent haze, operators agree to take proactive steps to manage visible emissions, such as seeking engineered solutions and improvements to emissions monitoring. Visible stack emissions are regulated by the Alaska Department of Environmental Conservation and monitored by the US Forest Service in cooperation with Alaska Department of Environmental Conservation. Forest Service rangers will provide timely feedback to vessel operators resulting from their observations.

PROTECT WILDLIFE: All operators agree to conduct their business in a manner which, whenever possible, avoids changing the natural behavior of wildlife in their vicinity including bears, mountain goats, whales, and nesting birds such as terns and oystercatchers.

Seals: Based on research by federal and state agencies, NOAA Fisheries recommends the following guidelines for all vessel types and at all glacial areas. It may not be practicable to follow every guideline on each visit, but vessel operators should exercise caution to minimize disturbance to seals.

- 1. All vessels (kayaks to cruise ships) should strive to maintain 500 yards (about 0.25 mi) from seals without compromising safe navigation. Make an approach plan to avoid surprising seals. Be equally cautious to reduce disturbance when departing the fjord as arriving.
- 2. Minimize wake, avoid abrupt changes in course or engine pitch, and avoid loud noises (such as ice collisions) in the vicinity of seals. Consider avoiding use of PA systems on outer decks.
- **3.** Try to avoid traveling through thick ice, which provides habitat for birthing and nursing of pups. The absence of seals on the ice doesn't mean the area isn't being used.
- 4. Time visits when feasible to minimize overlap with the peak numbers of seals hauled out midday. Research shows most seas are hauled out and vulnerable to disturbance between 9 am and 4 pm.

- **5.** Tracy Arm guidelines May 15 to June 30:
 - During seal pupping, vessels should try to restrict travel to the southwestern half of the arm with 580 yards (approx. 0.33 mi) of the shoreline, and greater than 1250 yards (approx. 0.75 mi) from the glacier, to avoid higher seal densities along the eastern side of the arm and closest to the glacier.
 - When ice is thick, vessels should stop north of a line drawn east from Tern Point.

The complete Alaska Harbor Seal Approach Guidelines in Glacial Fjords may be found at: https://alas-kafisheries.noaa.gov/pr/harbor-seals

EXERCISE RESTRAINT: In order to:

- Reduce impacts to wildlife, including bears, goats, seals and birds;
- Respect the wilderness experience of other users including appreciation of natural and undeveloped qualities and outstanding opportunities for solitude, and
- Honor Wilderness Act checks on technology and human agency,

WBMP signatories agree to refrain from drone use in Tracy and Endicott Arms, Holkham Bay and Ford's Terror. Each season operators may make a one-time exception for drone use after July 31st (after newborn wildlife has fledged or weaned). This exception should:

- Be of short duration,
- Occur in the absence of other users, and
- Maintain as great a distance from wildlife as possible.

As a reminder: for designated wilderness above mean high tide, it is illegal to launch, land or possess a drone in designated wilderness per 36 CFR 261.18(a).

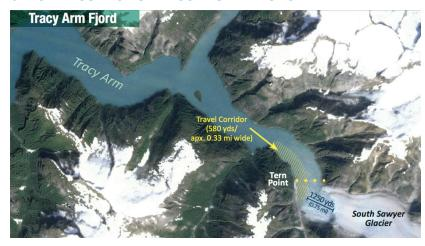
KEEP IT ALIVE: All vessel operators agree to include these guidelines in annual training and respective policies and procedures documentation. Operators will provide feedback about compliance with the above guidelines to other operators and the appropriate agency.

Send emails/queries to:

Sean Rielly, Lead Wilderness Ranger, srielly02@fs.fed.us


Don MacDougall, Wilderness Program Manager, dmacdougall@fs.fed.us

EXHIBIT A: NOAA HARBOR SEAL APPROACH GUIDELINES IN GLACIAL FJORDS FOR VESSEL OPERATORS



**2015 map. South Sawyer Glacier position may have changed. Vessels advised to maintain recommended travel corridor and distance from the encountered glacial face.





NOAA Fisheries recommends the following guidelines specific to Tracy Arm May 15 to June 30:

- During seal pupping, vessels should try to restrict travel to the southwestern half of the arm with 580 yards (approx. 0.33 mi) of the shoreline, and greater than 1250 yards (approx. 0.75 mi) from the glacier, to avoid higher seal densities along the eastern side of the arm and closest to the glacier.
- When ice is thick, vessels should stop north of a line drawn east from Tern Point.



Reference Guideline #57—No Wake Zone—Smugglers Cove Area

EXHIBIT B: RECOMMENDED AREAS FOR INTERPRETIVE ANNOUNCEMENTS

The following is a summary of locations where outside announcements would affect the fewest visitors: (see map)

- 1) Stephens Passage before entering Holkham Bay would be a good place to introduce Tracy Arm. Since the waterway is wide, announcements would not impact campers, kayakers, fishermen on shore, beach-walkers, hunters and other users of the wilderness area.
- 2) There is an approximate five-mile stretch beginning one mile east of the Tracy Arm elbow and ending one mile west of the first large U-shaped valley on the north shore. This would be a good area for short (5 minute) interpretive announcements to be made to guests (between N57.922776/W133.563637 and N57.915954/W133.452213).
- 3) There is another approximate four-mile stretch within the Tracy Arm S turns. It begins one mile north of the third U-shaped valley on the south shore, approximately eleven miles east of the elbow. It ends 1.5 miles west of Sawyer Island. This would be a good area for short interpretive announcements to be made to guests (between N57.887659/W133.307565 and N57.884008/W133.213526).
- 4) At the end of Tracy Arm, a few miles from South Sawyer Glacier is another area where there is an opportunity to present a short (5 minute) interpretive announcement (between N57.860754/ W133.131673 and the face of the S. Sawyer Glacier). It would be preferable to leave a "quiet zone" within a few miles of Sawyer Island, to ensure a more peaceful environment for those people who may be camping on the island.
- **5)** P.A. announcements are more likely to disturb visitors and wildlife in Endicott Arm due to the greater amount of islands, bays and anchorages. The recommended location for announcements

in Endicott Arm is between one mile southeast of the entrance to Fords Terror and one mile northwest of the entrance to North Dawes Inlet (between N57.585560/W133.163017 and N57.515926/W133.053845).

Exhibit B Map: yellow zones depict areas where public announcements might be disruptive.




Recommended language for PA announcement in Stephens Passage or just prior to entering Tracy/Endicott Arm, and/or for printing in ship's daily program onboard which explains the intentions of this joint effort between all vessel operators and the USFS:

We're about to enter one of the most pristine Alaskan environments that we'll see on our voyage. Tracy Arm is a thirty-mile glacial fiord that reaches deep into the Coast Mountains and deep into our glacial past. With old-growth temperate rain forest here at its beginning and active tidewater glaciers at its upper reaches, our visit to Tracy Arm is a trip in time back to the Pleistocene ice age.

Tracy Arm is a special place. Recognizing its extraordinary biological, scenic, and recreational values, Congress protected the surrounding land as part of the National Wilderness Preservation System. The designation provides permanent protection for this part of the Tongass National Forest, ensuring that it remains a place of wild nature. It's a land for wildlife, timeless forests, and the enjoyment of the American public.

To help preserve Tracy Arm's wild character, tour companies and the Tongass National Forest created a set of guidelines for visiting the area. Our cruise company helped develop the guidelines and proudly supports their goals, which include special considerations for wildlife, air quality, and other natural systems. In accordance with the agreement, we will limit our outside announcements within the fiord, helping preserve a quiet environment both for wildlife and for other visitors. During the next few hours, our naturalists will make a few announcements.



Attachment J: Juneau Cruise Ship Schedule

	FKL	FKL	ICT FKL.	CT AS FKL
Saturday, May 4	Saturday, May 11 JNU JSLAND PRINCESS 08:00-21:00	Saturday, May 18 INU CORAL, PRINCESS ONU O'UEN ELIZABETH 13:00-21:00	Saturday, May 25 INU NG SEALION 06:00-23:00 INU ISIAND PRINCESS 08:00-21:00 INU REGATTA 09:00-18:00	Saturday, June 1 INU NGO JEST INU CARNIVAL LEGEND INU CORNAL PRINCESS INU CORNAL PRINCESS
FKL	FKL	b	CT	AJD FKL AS
Friday, May 3 JNU 1SLAND PRINCESS 12:00-22:00	Friday, May 10 TOO ALP PRINCESS INU VOLENDAM 13:00-22:00	Friday May 17 NU 'YOJENDAM 18:00-22:00	Friday, May 24 INU DISHERYWONDER INU VOLENDAM 18:00-22:00	Friday, May 31 DIN DINSTAY WONDER MU WARRAN OUEST MU STAN SIN SIN SIN SIN SIN SIN SIN SIN SIN SI
FKL	FKL	AJD FKL	AS CT AJD FKL	ICT AJD AS ACT CT FKL
Thursday, May 2 FKL, INU STAR PRINCESS 09:00-22:00	Thursday, May 9 TOWN GODDIN PRINCESS THO GRAND PRINCESS THO GRAND PRINCESS THE STATE OF THE STAT	Thursday, May 16 INU NORWEGIAN IEWEL INU CARNIVAL LEGEND 14:00 - 25:00	Thursday, May 23 INU EGIPBE INU EGIPBE INU NOODBAM NOOBBAM INU NOOBBAM INU OUERVELIZABETH 11:00-22:00	Thursday, May 30 NU 7665 845, BIRD NU 7666 845, BIRD NU 7660 8415 NU 1670 8415 NU 1670 8416 NU 1
FKL	FKL	AS AJD CT FKL	FKL AJD CT AS	FKL CT AJD AS
Wednesday, May 1 INU CARNIVAL LEGEND 12:00-22:00	Wednesday, May 8 INU CARNIVAL LEGEND 14:00-25:00	Wednesdy, May 15 INU WESTERDAM INU ESTERBAM INU ESTERBE INU NOORDAM INO NOORDAM INO STAR PRINCESS IN 1230-22:15	Wednesday, May 22 INU ROYALPRINCESS INU SEVERAL SEAS MARINER FOOD 14:00 INU WESTERDAM INU SETERDAM INU STAR PRINCESS INU STAR PRINCESS	Wednesday, May 29 INU 60,1Dn PRINCESS INU 60,2Dn PRINCESS INU 10,000,20 INU 10,000,20 INU 10,000,20 INU 10,000,20 INU 10,000,20 INU 11,20,21,15
	AJD	AJD AS AJD	AJD AJD AJD	AJD AJD ACT FKL CT AJD
Tuesday, April 30	Tuesday, May 7 NO OOSTERDAM 1300-2140 NU NORWEGIAN BLISS 14:30 - 23:00	Tuesday, May 14 NO NORWEGIAN JOY NO NORWEGIAN JOY NO MILLENNUM NO 12:00 - 21:30 NU NOY 21:30 NU NO 20:21:30 NU NORWEGIAN BLISS 14:30 - 23:30	Tuesday, May 21 INU NORWEGIAN JOY INU RADJANCE OF THE SEA OF 0700-11:30 INU GOLDISH PRINCESS 08:00-21:15 INU OOSTHEDAM 13:00-21:00 INU NORWEGIAN BLISS 14:30-23:00	Thesday, May 28 NO MORNEGIAN JOY NO MOLE 15:00 N
	CT AJD	FKL CT AS AD	FKL CT AB	FKL CT AS AJD
Monday, April 29	Mondey, May 6 INU NIETWAMSTERDAM INU TEURODAM ISO0-2260 INU NORWEGIAN JOY IA30-2260	Monday, May 13 NU RUBY PRINCESS NU NIEWA AMSTERDAM 11.00-22.10 NU HURODAM 15.00-22.00 NU SOLSTICE 13:30-22.00	Monday, May 20 NU RIGHY PRINCESS NU NIEWA MASTERDAM 11.00-22.00 NU EURODAM 15:00-22.00 NU SOLSTICE 13:30-22.00	Monday, May 27 INU RIDBY PRINCESS INU RIDBY PRINCESS INU RIDBY AMSTERDAM INU RIDBY 2240 INU ELVO 2240 INU ELVO 2340 INU ELVO 234
FKL		CT CT	FKL AJD CT CT	CT FKL ADD AS
Sunday, April 28 JNU RUBY PRINCESS O9:400 - 22:40	Sunday, May 5	Sunday, May 12 INU SEVENS SEAS MARINER 09:00-23:00	Sunday, May 19 ISLAMDPRINCESS INU ISLAMDPRINCESS INU OVACTION OF SEAS ON/00-21:00 INU MILLENNINM ORIGORIUM ORIGORIUM IS-30:00 INU GRAND PRINCESS INU MAASIAM IR-30-23:00 INU AAA-SIAM	Sunday, May 36 INU NG VEFTURE INU NGOAL 2340 INU NGOAL PRINCESS INU RAJJA NGO INU RAJJA NGO INU NAJJA NGO INU OWATIONOF SEAS ILLO 21100
<u>8</u> 8	\vec{S}	\$ K	\$	\$

Attachment J: Juneau Cruise Ship Schedule

ICT AS FKL AID	IVF AJD FRL C CT ACT	ICT AJD FKL C CT ACT	IVF AS FKL	AJD ICT AS ACT FREE CT
Standay, June 8 INU NG SEA LION 06:00 23:00 INU CARNIVAL LEGEND OF 07:00 - 15:00 INU ISAND PRINCESS INU SEVIES SEAS MARINER 06:00 - 23:00 IL:00 - 23:00 IL:00 - 23:00	Salutday, June 15 NO GOOU-23:00 CARNIVAL LEGEND CARNIVAL LEGEND NO GOOU-23:00 NO GOOUR SALORING SEADOUR SOLORIN SOLORING NO GOOUR SEADOUR NO GOOUR NO GEOUP	Saturday, June 22 INU NG SEA JLON OGO07-23:00 INU CARNIVAL LEGEND OT/00-15:00 INU SILVER MINER OF/00-15:00 INU SILVER SEA INU SEAVINA ISLAND PRINCESS ON SEAVINA INU SEAVINA INU REGATIA INU REGATIA	Salturday, June 29 INU NG QUEST OGGO0-23:00 INU CARRIVAL LEGEND OGGO-23:00 INU CORAL PRINCESS OR:00:20:20:00 INU SEVEN SEAS MARINER 10:00-23:00	Saturday, July 6 INU LE SOLEAL OE-60-21:00 INU OE-60-23:00 INU CARNIVAL LEGEND OF-700-15:00 INU CRYSTAL SYMPHONY OR-60-80-00 ISLAND PRINCESS INU SIAND PRINCE
Saturd JNU JNU JNU JNU	Saturd JNU JNU JNU JNU JNU	Saturd JNU JNU JNU JNU JNU	Saturd JNU JNU JNU	Saturd JNU JNU JNU JNU JNU
AJD AS FKL CT	AJD	AJD FKL CT AS	AJD AS CT FKL	AJD FKL AS CT
AS INU DISNEY WONDER TO INU MAKTERDIAM AND INU AZMARA QUESTI INU VOLENDAM ISO0 - 22:00 INU VOLENDAM ISO0 - 22:00	ADD INU DISNEY WONDER AS INU VOLENDAM CT 13:00-72:00 FKL	HELL IN DISNEY WONDER AS IN AMERICAN AM	AD NU DISNER WOUDER NU DISNER WOUDER AS NU ASUKA, II ASU	AS NU DISNEY WONDER NU DISNEY WONDER CT NU REGATTA NU SEVER SEAS MARINER NU SEVER SEAS MARINER NU VOIENDAM 13:00-22:00
Thursday, bune 6 NU ECLIPSE 07:30-20:00 NU NOORDAM 08:00-18:00 NU NORWEGIAN JEWEL 11:00-21:00	Thursday, June 13 INU NORWEGAN JEWEL INU COCKWEGAN JEWEL INU CECIPER INU WEFFERDAM INU WEFFERDAM INU OUEN ELIZABETH 14:00 - 22:00	Thursday, June 20 INU STARL LIGGEND INU STARL LIGGEND INU COLPERS INU NOORDAM INU NOORDAM INU NOORWEGIAN JEWEL ILIOO-21:00	Thursday, June 27 INU NORWEGIAN IEWEL INU COLTSI:S INU EGLIPSE 07:30-26:00 INU WIESTERDAM 08:50-18:00 INU CRYSTAL SYMPHONY 12:00-23:00	Thursday, July 4 INU ECLIPSE DAY 2000 INU NOORDAM 08:00-18:00 INU NORWEGIAN IEWEL 11:00-21:00 INU AMSTERDAM 14:00-23:00
FKL CT AS	AJD FKL CT AS	AJD ACT CT AS	FKL AJD CT AS	FKL ACT CT AS
Wednesday, June 5 Wordnesday, June 5 NO 962-91-760 NO 10:00-22:00 NU VESTERDAM INU STARPRINCESS INU 27:47 PRINCESS	Wednesday, June 12 INU SILVERAMUSE INU GOLDERAMUSE INU GOLDERAMUSE INU GOLDERAMUSE INU NOORDAM INU NOORDAM INU STAR PRINCESS ILEGO-22:16	Wednesday, Inne 19 INU ROYAL/PRINCESS INU ROYAL/PRINCESS INU GRAND/PRINCESS INU GRAND/PRINCESS INU VIKTRADAM INU WESTERDAM INOG-22:00 INU STAR PRINCESS INU STAR PRINCESS	Wednesday, June 26 INU GGLDBIP PRINCESS OG:30-17:00 INU AZAMRA QUEST OS:00-23:00 INU NOORDAM IO:00-22:00 INU STAR PRINCESS II:30-22:15	Wednesday, July 3 INU ROYAL PRINCESS OC30-17:00 NO STARL LEGEND OT00-15:00 INU WESTERDAM IO00-22:00 INU STAR PRINCESS IL:30-22:30 INU SUN PRINCESS
AJD AS AJD	AJD AZD ACT FKL CT AJD AJD	AJD AS FKL.	AJD AS FKL CT AJD	AJD AS CT AJD
Thresday, Line Proceedings of the Sea Organization of The Sea Number of The Sea Numb	Tuesday, June 11 Tuesday, June 11 NORWEGAN JOY O'GOO-15:30 NU WILLYGORON NU WIGNAC 21:30 NU WIGNAC 21:30 NU ROYAL PRINCESS 08:00-21:30 NU OSYTERAN 15:00-21:30 NU NORWEGAN BLISS 14:30-23:30 NU SILVER MUSE	Tuesday, June 18 JNU NORWEGIAN JOY 07,000-13:30 JNU RADJANG OF THE SEA 07:00-21:30 JNU GOLDEN PRINCESS 08:00-21:31 JNU OSTERBAM 13:00-21:30 JNU NORWEGIAN BLISS 14:30-23:30	Tucsday, June 25 JNU NORWEGIAN JOY 07:00-13:30 JNU MILLENNIUM 07:00-21:30 JNU ROYAL PERINCESS 08:00-21:15 JNU OOSTERDAM 13:00-21:00 JNU NORWEGIAN BLISS 14:30-23:30	Tucsday, July 2 INU NORWEGIN JOY 07:00-13:30 INU RADIANCE OF THE SEA 07:00-21:30 INU GOLDEN PRINCESS 08:00-21:15 INU OSSTERRAM 13:00-21:00 INU NORWEGIAN BLISS
FKL CT AS AJD	FKL CT AJD AJD	FKL CT AJD AJD	FKL CT AB	ACT FKL CT AS
Monday, June 3 NW RUBY PRINCESS I II:00-22:15 NW NEEW-AMSTERDAM I 3:00-22:00 NW EURODAM INU EURODAM I 3:00-23:00	Monday, June 10 INU RIGHY PRINCESS INU NIEWW AMSTERDAM 11360-2250 INU EURODAM 1360-2250 INU SOLSTICE 11340-22500 INU MAASDAM 14400-23500	Monday, June 17 NU RUBY PRINCESS I 11:00-22:15 NU NIEUW AMSTERDAM 13:00-22:00 NU URRODAM 13:00-23:00 NU AZAMARA OUEST 13:30-23:00	Monday, June 24 INU RUBY PRINCESS 11:00-22:15 INU NIEUWANSTERDAM 13:00-22:00 INU EURODAM 13:00-23:00 INU SOLSTICE INU SOLSTICE INU SOLSTICE	Monday, July 1 JUN VIKING ORION 08:00-16:30 JUN RUBY PRINCESS 11:00-22:15 JUN VIEWD AMSYLERDAM 13:00-22:00 JUN EURODAM 13:00-23:00 JUN SOLSTICE 13:30-22:00
FKL AJD AS CT	IVF ICT FKL CT AJD AS	FKL AJD AS	TVF FKL AJD AS CT	FKL AJD CT AS ACT
Mundy, June 2 JNU ISLAND PRINCESS 06.30-160 JNU MILLENNUM 09.00-21:00 JNU OVATION OF SEAS JNU OVEN PLIABETH 12.00-21:00 14.00-22:00	Sunday, June 9 INU NGVENTURE 06:00-23:00 NGO-23:00 NGO-23:00 NGO-23:00 NGO-23:00 NGO-23:00 NGO-23:00 NGO-23:00 NGO-23:00 NGO-21:00 NGO-21:00 NGO-21:00 NGO-21:00 NGO-21:00	Sunday, June 16 INU ISLAMD PRINCESS 06530-16600 INU MILLENNIUM 09500-21:00 INU OVATION OF SEAS 12:00-21:00	Sunday, June 23 INU NG VENTURE 06:00-23:00 INU CORAL PRINCESS 06:30-16:00 INU RADJANCE OF THE SEA 09:00-21:00 INU OVATION OF SEAS INU QUEEN ELIZABETH 14:00-21:00	Sunday, June 30 INU ISLAND PRINCESS 06:30 - 16:00 INU MILLENNIUM 09:00 - 21:00 INU SILVER MUSE 09:00 - 23:00 INU MAASDAM IL-20 - 21:00 IL-20 - 21:00

Attachment J: Juneau Cruise Ship Schedule continued

CT AS FKL	AJD ICT AS CT FKL ACT	AS FKL	ICT AS AD FKL ACT	IVF AJD FKL CT
Santudy, July 13 NU VG OUEST 06:00-23:00 NU CARNIVAL LEGEND 07:00-15:01 NU CORAL PRINCESS 08:00-21:00	Salurday, July 20 INU LE SOLLEAL 06600-18:00 INU NG SEA LION 06:00-23:00 INU CARNIVAL LEGEND 07:00-15:00 INU SEVENSES AMARINER 06:00-17:00 INU SILAYBENICES INU SILAYBENICES 06:30-21:00 INU SILAYBENICES	Saturday, July 27 INU NG OUEST 06:00-23:00 INU COPAL, PRINCESS 08:00-21:00 INU SEYEN SEAS MARINER 10:00-23:00	Saturday, August 3 NU KG SEA, LION KG SEA, LION CARNIVAL LEGEND NU CARNIVAL LEGEND NU LE SOLLEAL NU LE SOLLEAL NU SILVARA SILVARA SILVARA SILVARA NU SECURI SEG	Saturday, August 10 INU NG OUEST 06:00-23:00 INU CARNIVAL LEGEND 07:00-15:00 INU VIKING ORION 08:00-17:00 INU CORAL PRINCESS INU SEVEN SEAS MARINER 10:00-23:00
AJD AJD I	ICT 15 IC	AJD J	AJD S A A A A A A A A A	Abb (CT) J
Friday, July 12 Thru Dissury Wonder No Geodo - 17:00 NU RIGGATTA 11:00-19:00 INU VOLENDAM 13:00-22:00	Friday, July 19 INU NG SER BIRD 06:00-23:00 INU AMSTERDAM 08:00-22:00 INU REGATIA 12:00-23:00 INU VOIENDAM 13:00-22:00	Friday, July 26 INU DISNIET WONDER 06:45 - 16:45 INU STAR LEGEND 07:00 - 15:00 INU CRYSTAL SYMPHONY 07:00 - 15:00 INU VOLENDAM 13:00 - 22:00	Friday, August 2 INU DISNEY WONDER 06:45 - 16:45 INU AMSTERDAM 08:00-22:00 INU STAR LEGEND INU STAR LEGEND INU VOLENDAM ISO0-22:00 INU AZAMARA QUEST IS30-23:00	Friday, August 9 INU DISNIFY WONDER 06:45-16:45 INU VOLENDAM 13:00-22:00
AJD AS CT FKL	AS CT AJD FKL	AJD AS CT FKL	AS CT AJD FKL	AJD AS CT FKL
Thursday, July 11 Thursday, July 11 Thursday, July 11 Thursday, July 12 Thursday, Ju	Thursday, July 18 INU ECLIPSE 07:30-20:00 INU NOORDAM 08:00-18:00 INU NORWEGIAN JEWEL 11:00-21:00 INU GRAND PRINCESS INU GRAND PRINCESS	Thursday, July 25 INU NORWEGAN JEWEL O'500-13:15 INU ECLIPSE O'730-20:00 INU WESTERDAM O'8500-18:00 INU CARNIVAL LEGEND 14:00-22:00	Thursday, August 1 NU ECLIPSE 07:30-20:00 NU NOORDEAN NU NORWEGAN JEWEL 11:00-21:00 NU CRYSTAL SYMPHONY 12:00-21:00	Thursday, August 8 INU NORWEGAIAN JEWEL 07:00-13:15 INU ECLIPSE 07:30-20:00 INU WESTERDAM 08:00-18:00 INU GRANU PRINCESS 08:00-21:00
FKL AJD CT AS	FKL AJD ACT CT AS	AJD CT AS	AJD CT AS	FKL
Wednesday, July 10 NU GGLJEN PRINCESS NU VIGNG ORDON NU OROO 17:30 GGAND PRINCESS NU OGORAM NU NOORDAM 10:00 - 22:30 NU STAR PRINCESS	Wednesday, July 17 INU ROYAL PRINCESS OG.30-17:00 ROY CRYSTAL SYMPHONY OY:00-18:00 INU AZAMRA OUEST OB:00-23:00 INU WESTERDAM ID:00-22:00 INU STAR PRINCESS INU STAR PRINCESS	Wednesday, July 24 INU GOLDISP PRINCESS GOLDISP PRINCESS INU AZAMKA OUEST NOU NOORDAM INU 1600-22:0 INU STAP PRINCESS IZ:30-22:15	Wednesday, July 31 NU ROYALPRINCESS NO SEASOURN SEASOURN SEASOURN NU WESTERDAM JOGO-22:00 NU STARPRINCESS 12:30-22:15	Wednesday, August 7 INU GOLDEN PRINCESS 06:30-17:00 INU NOORDAAM 10:000-22:00 INU STAR PRINCESS 12:30-22:15
ICT I I I I I I I I I I I I I I I I I I	AJD J	AJD 1	AJD 1 AJD 1 AJD 1 AJD 1 AJD 1 AJD 1 AJD AJD AJD	AJD J
NU NG SEA BIRD NU NG SEA BIRD 10 6:60 - 23:00 NU NOWEGLAN JOY NO OF 21:30 NU ROYAL PRINESS NE GO - 21:15 NU STAR LEGEND NU OOSTERDAM 13:00 - 21:00 NU NORWEGLAN BLISS NU HARIOS NORWEGLAN BLISS NU HARIOS NORWEGLAN BLISS NU HARIOS NORWEGLAN BLISS NU HARIOS NORWEGLAN BLISS NU NORWEGLAN BLISS NU HARIOS NORWEGLAN B	SEA	Tuesday, July 23 INU NORWEGEAN JOY 07:00-13:30 INU MILLENUUM 07:00-21:30 INU ROYAL PRINCESS FROM 06:00-21:30 INU OOSTIERDAM 13:00-21:00 INU NORWEGIAN BLISS 14:30-23:00	Tuesday, July 30 NU NORWEGIAN JOY O'750-13:30 NU RADJANCE OF THE SEA A O'750-21:30 OF 13:30 NU VIKING ORION NU GOLDENPRINCESS FOR OGOLDENPRINCESS NU GOOSTERDAM I 3:40-21:40 NU NORWEGIAN BLISS H:30-23:300	Tuesday, August 6 INU NORWEGIAN JOY 07:00-13:30 INU MILLENDUM 07:00-21:30 INU ROYAL PRINCESS FOR 08:00-21:30 INU ROYAL PRINCESS FOR 08:00-21:30 INU NORWEGIAN BLISS FOR 08:00-21:30 INU NORWEGIAN BLISS FOR 08:00-21:30
ACT FKL CT AS AJD	FKL CT AS AJD	ACT FKL CT AS AJD	FKL ACT CT AS AJD	FKL CT AS
Monday, July 8 NU SEABOURN 17.09 23:30 NU RUJY PRINCESS NU NEUW MASTERDAM 13.00 - 22.00 NU EURODAM 13.00 - 23.00 NU SOLSTICE 13.30 - 23.00	Monday, July 15 INU RUBY PRINCESS 11:00-22:15 INU NEUW AMSTERBAM 13:00-22:00 INU EURODAM 13:30-23:00 INU SOLSTICE INU SOLSTICE	Monday, July 22 INU SEADOURN SOLOURN 08:00-20:00 INU RUBY PRINCESS III 00-22:15 INU NEUW AMSTERDAM 13:00-22:00 INU EURODAM INU SOLSTICE IS-30-22:00	Monday, July 29 INU RUBY PRICESS II 100-22:15 INU REGALTA 13:00-21:00 INU BURDAM INDO, 22:00 INU BURDAM INDO, 23:00 INU SOI, STICE I	Monday, August 5 INU RUBY PRINCESS II.00-22:15 INU NEUW AMSTERDAM II.00-22:00 INU EURODAM INU SOLSTICE INU SOLSTICE II.30-22:00
IVF FKL AJD AS	FKL AJD AS CT	IVF FKL CT AJD AS	FKL AJD CT AS ACT	CT FKL AJD AS
Sunday, July 7 NU NG VERYINE 06609-23-00 NU GE30-16-00 NU GE30-16-00 NU GE30-17-00 NU GE30-17-00 NU AZAMARA QUEST NU AZAMARA QUEST NU AZAMARA QUEST	Sunday, July 14 INU ISLAND PRINCESS INU GG-50-16:00 INU MILLENUUM 60:00-21:00 INU COVATION OF SEAS INU SILVER MUSE INU SILVER MUSE	Sunday, July 21 NO USCAPETUDE OCORA, PRINCESS NO CORA, PRINCESS NO USCOR, ORDO NO VIKING ORDO NO WIKING ORDO NO WATON OF THE SEA IZ-00-21:00 12:00-21:00	Sunday, July 28 INU ISLAND PRINCESS INU GG-0-1600 INU MILLENUUM SILVER MUSE INU OVATON OF SEAS INU GRAND PRINCESS INU GRAND PRINCESS	Sunday, August 4 INU NGVERTURE 06:000-23:00 CORA, IPRINCESS NU RADIANCE OF THE SEA INU RADIANCE OF THE SEA INU OVATION OF SEAS 12:00-21:00
	Sumda JNU JNU JNU JNU	Sunda JUNIC JUNIC JUNIC JUNIC	Semidal Semida	Sumd DNC DNC DNC DNC DNC

Attachment J. Juneau Cruise Ship Schedule continued

ICT ACT AS FKL AJD CT	IVF AS FKL CT AJD	AS FKL AJD CT	FKL	FKL
Salurday, August 17 NU NG SEA LLON 06:00-23:00 NU STAR LEGEND 07:00-15:00 NU CARNIVAL LEGEND 07:00-15:00 NU SILAND PRINCESS 08:00-21:00 NU SILVER MISE NU SILVER SEAS MARINER 09:00-23:00	Saturday, August 24 INU NG OUEST 06:00-23:00 INU CARNUAL LEGEND 07:00-15:00 INU CORAL PRINCESS 08:00-21:00 INU SEYEN SEX SMARINER IO:00-23:00 INU STAR LEGEND IZ:00-26:00	Saturday, August 31 NU CARNIVAL LEGEND ON 15:00 15:00 NU 15:ADPRINCESS NU 58:ADPRINCESS NU 58:ADPRINCESS NU 58:20:20 NU 58:20:20	Saturday, September 7 INU CORA, PRINCESS OS.00-21:00 SEVEN SEAS MARINER 10:00-23:00	Saturday, September 14 DNU CARNYAL, LEGEND AND SEVEN SEAS MARINER 13:00 - 23:00
AJD J	AJD J AS J AS J CT J CT J J	S AJD J AJC T AJC	AJD J S CT CT FKL	S AJD J J FKL CT
Friday, August 16 INU DISINEY WONDER 06:45-16:45 INU AMSTERDAM 08:00-22:00 INU VOLENDAM INU VOLENDAM	Friday, August 23 INU DISNEY WONDER 06:45-16:45 INU REGATIA 11:00-18:00 INU CRYSTAL SYMPHONY 12:00-22:00 INU VOLENDAM 13:00-22:00	Friday, August 30 INU DISNEY WONDER 06:00-13:15 INU AMSTERDAM 08:00-22:00 INU REGALTA 12:00-23:00 INU VOLENDAM 13:00-22:00	Friday, September 6 INU DISNIPE WONDER 06:45-16:45 INU STAR LEGEND 07:00-22:00 INU VOIENDAM 13:00-22:00 INU GRAND PRINCESS 13:30-22:30	Friday, September 13 NU DISNEY WONDER 06:00-13:15 NU AMSTERDAM 06:00-22:00 NU ISLAVID PRINCESS NU VOLENDAM 13:00-22:00
AS CT AJD	AJD AS CT	AS CT FKL AJD	AJD AS CT CT FKL	AS CT AJD FKL
Thursday, August 15 INU ECLIPSE 07:30-20:00 INU NOORNAM 08:00-18:00 INU NORWEGAN JEWEL 11:00-21:00	Thursday, August 22 INU NORWEGAN UEWEL NO. 13-15 INU ECLIPSE INU GESTA 20-00 INU WESTERDAM OB-00-18:00	Thursday, August 29 INU ECLIPSE INU ECLIPSE INU ROORDAM 08:00 - 18:00 INU GRYSTAL SYMPHONY 09:00 - 18:00 INU NORWEGAN JEWEL 11:00 - 21:00	Thursday, September 5 INU NORWEGIAN IEWEL NO 18.15 INU EGLIPSE 07.30 - 20.00 INU WISTERDAM 08.00 - 18.00 INU CRYSTAL SYMPHONY 13.00 - 22.00	Thursday, September 12 NU ECLIBS NU CORTADA NU NOORDAM NOORDAM NU NOORWICGIAN JEWEL NU CRYSTALLSONPHONY 15:00-22:00
FKL AJD CT AS	FKL CT AS	ICT FKL ACT AJD AS	AJD CT AS	FKL
Wednesday, August 14 INU ROYAL PRINCESS 06:30-17:00 CRYSTAL SYMPHONY 07:00-18:00 INU WESTERDAM 10:00-22:00 INU STAR PRINCESS II:30-22:15	Wednesday, August 21 NDU GOLDEN PRINCESS 06:30 - 17:00 NDU NOORDAM 10:00 - 22:00 NDU STAR PRINCESS 12:30 - 22:15	Wednesday, August 28 NO ING SEA BIRD GE-60-23:00 NO ROYAL PRINCESS OE-30-17:00 SEA BOOLIN SOJOURN OE-30-17:00 SEA BOOLIN SOJOURN OE-30-10 NO USESTERDAM ING SERO-22:00 NO SETARDAM NO WESTERDAM ING SEA BRINCESS ING S	Wednesday, September 4 NPU GGDISPI PRINCESS GGDISPI PRINCESS NPU SEASOUNS OS SOFTON SOFTON SOFTON SOFTON SOFTON SOFTON SOFTON SOFTON SOFTON STAR PRINCESS 12:30 - 22:15	Wednesday, September 11 NU ROYA, PRINCESS NU WESTRADAM NU WESTRADAM NU STAR PRINCESS 12:30-22:15
AJD AS ACT FKL CT AJD	AJD AS AJD	S X X E	AJD AS FKL CT AJD	AJD FKL CT AJD
Tucsday, August 13 INU NORWEGIAN JOY 07:00-13:30 INU RADIANCE OF THE SEA 07:00-21:30 INU SEADOURN 07:00-23:00 INU GOLDENA ISOO-23:00 INU OOSTERDAM ISOO-21:00 INU NORWEGIAN BLISS INU NORWEGIAN BLISS INU NORWEGIAN BLISS	Tucsday, August 20 INU NORWEGAN JOY 07:000-13:30 INU MILLENUUM 07:00-21:30 INU ROYAL PRINCESS 08:00-21:30 INU OSVEGAN BLISS INU NORWEGAN BLISS 14:30-23:30	Tucsday, August 27 INU NORWEGIAN LOY 07:500-13:30 INU RADIANCE OF THE SEA 07:607-21:30 INU GOLDEN PRINCESS 08:600-21:15 INU OSSTERDAM 13:607-21:30 INU NORWEGIAN BLISS	Tucsday, September 3 INU NORWEGAN JOY 07:000-13:30 INU MILLENUUM 07:00-16:00 INU ROYAL, BENNCESS 08:00-21:15 INU OOSTERDAM INU NORWEGAN BLISS 14:30-23:30	Tuesday, September 10 INU NORWEGLAN JOY 07/00-13:30 INU GOLDEN PRINCESS 08:00-21:10 INU OOSTERDAM INU NORWEGLAN BLISS 14:30-23:00 14:30-23:00
FKL CT AS	FKL CT AS AJD	FKL CT AND	FKL CT AND	FKL CT AS AJD
Monday, August 12 INU RUBY PRINCESS 11:00-22:15 INU NIEUW AMSTIERDAM 13:00-22:00 INU EIRODAM 13:00-23:00 INU SOLSTICE 13:30-22:00	Monday, August 19	Monday, August 26 INU RUBY PRINCESS 11:00-22:15 INU NIEUW AMSTERDAM 13:00-22:00 INU EURODAM 13:00-22:00 INU SOLSTICE 13:30-22:00	Monday, September 2 INU RUBY PRINCESS 11:00-22:15 INU NIEUW AMSTERDAM INU SIGO-22:00 INU EURODAM INU SOLSTICE INU SOLSTICE INU SOLSTICE	Monday, September 9 INU RIDBY PRINCESS INU NIEUW AMSTERDAM IN 1360-2250 INU RIRODAM INU SOLSTICE IS30-2200 INU SOLSTICE IS30-2200
FKL AJD AS CT	IVF ICT FKL CT CT AJD	FKL AJD AS CT	CT FKL AJD AS	FKL AS CT
Sunday, August 11 INU ISLAND PRINCESS 06:30-16:00 INU MILLENUUM 09:00-21:00 INU OVATION OF SEAS INU SILYUR MUSE INU SILYUR MUSE	Sunday, August 18 INU NGVERTUUE 06:000-23:00 INU NGSEA BIRD 06:000-23:00 INU CORAL, PRINCESS INU GRAAD, PRINCESS INU GRAAD, PRINCESS INU RADDARCE OF THE SEA INU NOVATION OF SEAS IL:000-21:00 IL:000-21:00	Sunday, August 25 INU ISLAND PRINCESS 06:30-16:00 INU MILLENUUM 05:00-21:00 INU OVATION OF SEAS INU SILYUR MUSE INU ISL00-23:00	Sunday, September 1 INU NGVERTURE 06:000-23:00 INU CORAL PRINCESS 06:00-16:00 INU RADIANCE OF THE SEA INU RADIANCE OF THE SEA INU OVATION OF SEAS 12:00-21:00	Sunday, September 8 INU ISLAND PRINCESS INU GA50-16.00 INU ONATION OF SEAS INU SILVER MUSE 12:00-23:00
Sunda JNU JNU JNU JNU	Sunda JNU JNU JNU JNU JNU	Sund JNU JNU JNU JNU	Sunda JNU JNU JNU	Subdance Sub

Attachment J: Juneau Cruise Ship Schedule continued

b		
Saturday, September 21 INU SEVIN SEAS MARINER 11:00-20:00	Saturday, September 28	Saturday, October 5
AS FKL CT		
	Friday, September 27	Friday, October 4
AJD FKL AS CT		
	Thursday, September 26	Thursday, October 3
FKL AJD CT AS	CI	CI
Wednesday, September 18 INU GGIDJIN PRINCESS INU STAN LEGEND INU STAN LEGEND INU GRAN DYRINCESS INU STAR PRINCESS INU STAR PRINCESS INU STAR PRINCESS	Wednesday, September 25 JNU VORWIGGAN EWEL 14:00-22:00	Wednesday, October 2 IAU NORWEGIAN IEWEL 14:00-22:00
AJD CT AS	FKL AS CT AJD	AS
Tucsday, September 17 NO NORWEGIAN JOY NO OSOSTIBANA 1 1300 21:00 NU OSOSTIBANA 1 100 21:00 NU NORWEGIAN BLISS 1430 23:00	Nucady, September 24 Nuc OosytteRDAM 13:00-21:00 Nu WESTERDAM 13:00-22:00 Nu NOORBDAM 14:30-22:00 Nu NOORWEGIAN BLISS 14:30-23:00	Tuesday, October 1 INU SEABOURN SOJOURN SEABOURN SOJOURN INU WESTERDAM 13:00-23:00
FKL CT AS	FKL CT AS AJD	AS
	Monday, September 23 NU CARNIVAL LEGEND NU OFMON-1640 NU NEUW AMSTERDAM 1540-2240 NU EURODAM 1540-2250 NU NORWEGIAN JOY 1540-2350	Monday, September 30 JNU NORWEGIAN JOY 15:00 - 23:00
FKL	FKL	
Sunday September 15 INU CORAL PRINCESS INU OYATION OF SEAS 12:00-21:00	Simday, September 22 JNU ROYAL PRINCESS 09:00-22:00	Sunday, September 29

Notes:	





Notes:		

Notes:	





c/o Travel Juneau 800 Glacier Avenue #201 Juneau, AK 99801